October 26, 2017

ADDENDUM 1 – JOB 18

TO: All prospective bidders on project HLU-1-999(032), Job No. 18 scheduled for the November 17, 2017 bid opening.

The following plan and request for proposal revisions shall be made:

Plan Revisions:

See attached summary from Joshua M Loegering, PE, KLJ dated October 23, 2017 for an explanation.

Request for Proposal Revisions:

Remove and replace page 5 of 7 of the Proposal pages located at the beginning of the Request for Proposal, with the enclosed pages revised 10/24/2017.

The following changes were made to the Bid Items:

Spec	Code	Description	Description of Change
No.	No.	_	_
772	2070	LAW ENFORCEMENT CONFIRMATION LIGHT	Increased from 479 to 498 EA.

This addendum is to be incorporated into the bidder's proposal for this project. AASHTOWare Project Bids files should be updated by downloading the addendum file from the Bid Express online bidding exchange at http://www.bidx.com/ and load it into the AASHTOWare Project Bids program.

PHILLIP MURDOFF - CONSTRUCTION SERVICES ENGINEER

80:jwj Enclosure



October 23, 2017

ADDENDUM 1

To: All prospective bidders and suppliers on Project HLU-1-999(032) scheduled for the November 17, 2017 bid opening.

Please incorporate the following revisions into the plans for the referenced project:

Plan Revisions:

Remove and Replace Sheets 4-1, 4-2, 4-3, 4-4, 8-1, 11-1, 11-2, 11-3, 150-6, 150-14 and 150-19

Section 4 - Scope of Work

- Sheet 4-1: Added the intersections of Centennial Rd & 43rd Ave, Ward Rd, Ave C & Griffin St, Broadway Ave & 19th St and University Dr & Denver Ave.
- Sheet 4-2: Added the intersection of Centennial Rd & 43rd Ave.
- Sheet 4-3: Added the intersections Ward Rd, Ave C & Griffin St and Broadway Ave & 19th St
- Sheet 4-4: Added the intersection of University Dr & Denver Ave.

Section 8 - Quantities

- Sheet 8-1: Updated quantities to reflect the added confirmation lights

Section 11 - Quantity Summaries

- Sheet 11-1: Added the intersection of Centennial Rd & 43rd Ave.
- Sheet 11-2: Added the intersections Ward Rd, Ave C & Griffin St and Broadway Ave & 19th St
- Sheet 11-3: Added the intersection of University Dr & Denver Ave.

Section 150 - Intersection Layouts

- Sheet 150-6: Added the intersection of Centennial Rd & Trenton Dr.
- Sheet 150-14: Added the intersections Ward Rd, Ave C & Griffin St and Broadway Ave & 19th St
- Sheet 150-19: Added the intersection of University Dr & Denver Ave.

<u>Joshua M Loegering /s/</u> Joshua M Loegering, PE

BID OPENING: November 17, 2017

BID ITEMS

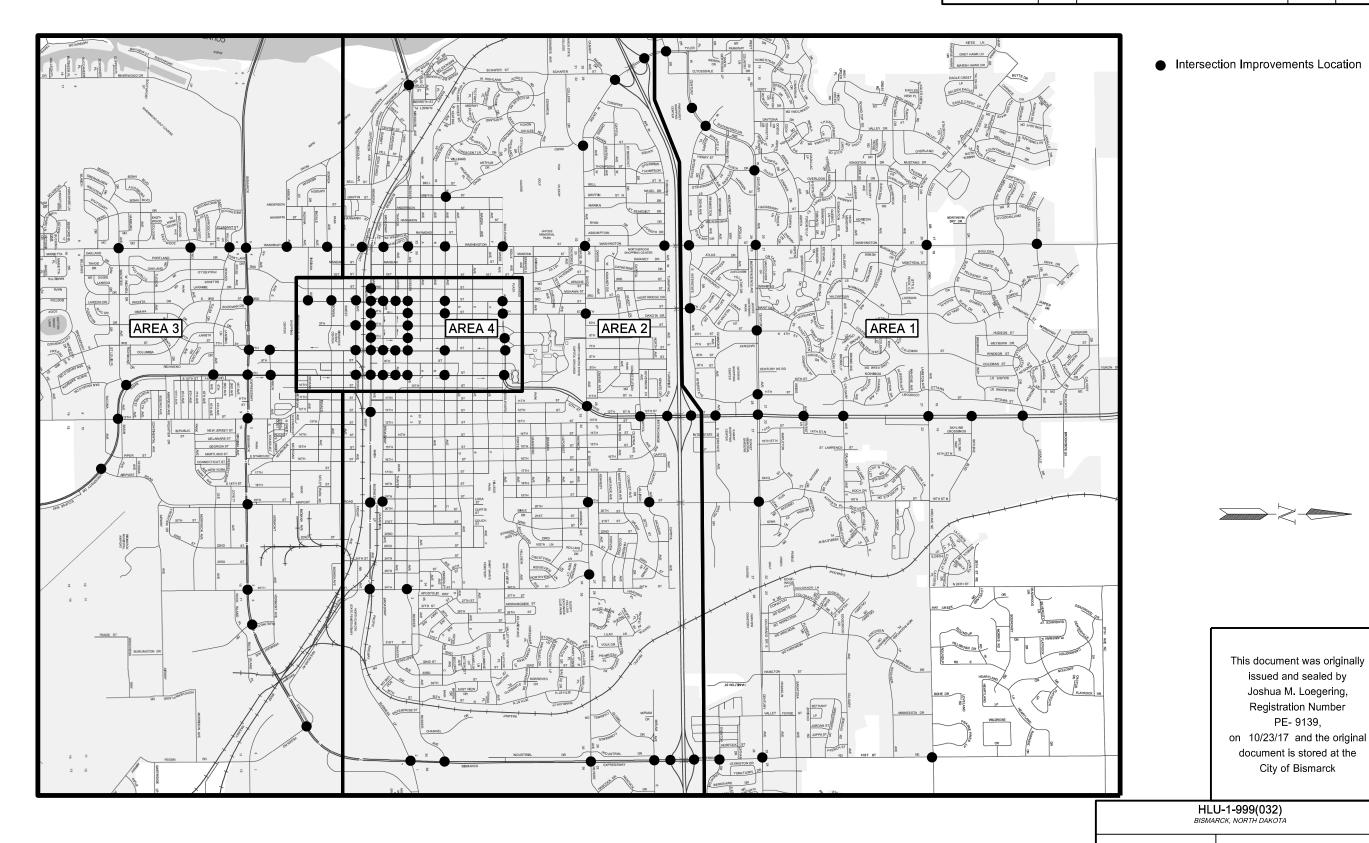
Job 018 Page 5 of 7

		BID ITEMS	Rev:	10/24/2017
roject:	HLU-1-999(032) (PCN-21817)			

Bidder must type or neatly print unit prices in numerals, make extensions for each item, and
total. Do not carry unit prices further than three (3) decimal places.

Item	Spec	Code			Approx.	Unit Price		Amount	
No.	No.	No.	Description	Unit	Approx. Quantity	\$\$\$\$\$	000	\$\$\$\$\$	00
001	103	0100	CONTRACT BOND	L SUM	1.				
002	702	0100	MOBILIZATION	L SUM	1.				
003	704	1100	TRAFFIC CONTROL	L SUM	1.				
004	772	2060	PEDESTRIAN COUNTDOWN SIGNAL HEAD-POST MTD	EA	423.				
005	772	2061	PEDESTRIAN COUNTDOWN SIGNAL HEAD-PEDESTAL MTD	EA	49.				
006	772	2070	LAW ENFORCEMENT CONFIRMATION LIGHT	EA	498.				
			TOTAL SUM BID						

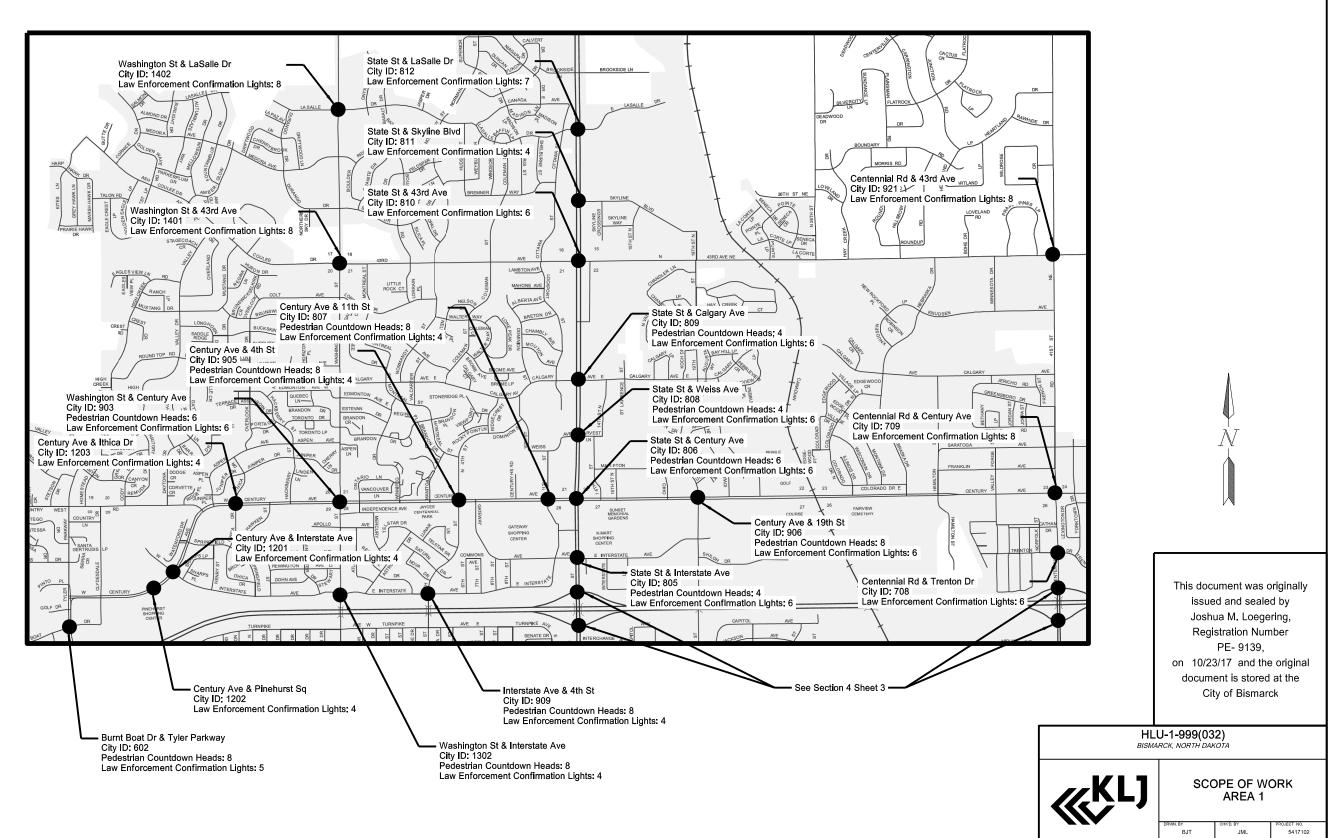
Revised 10/23/17	STATE	PROJECT NO.	SECTION NO.	SHEET NO.
	ND	HLU-1-999(032)	4	1

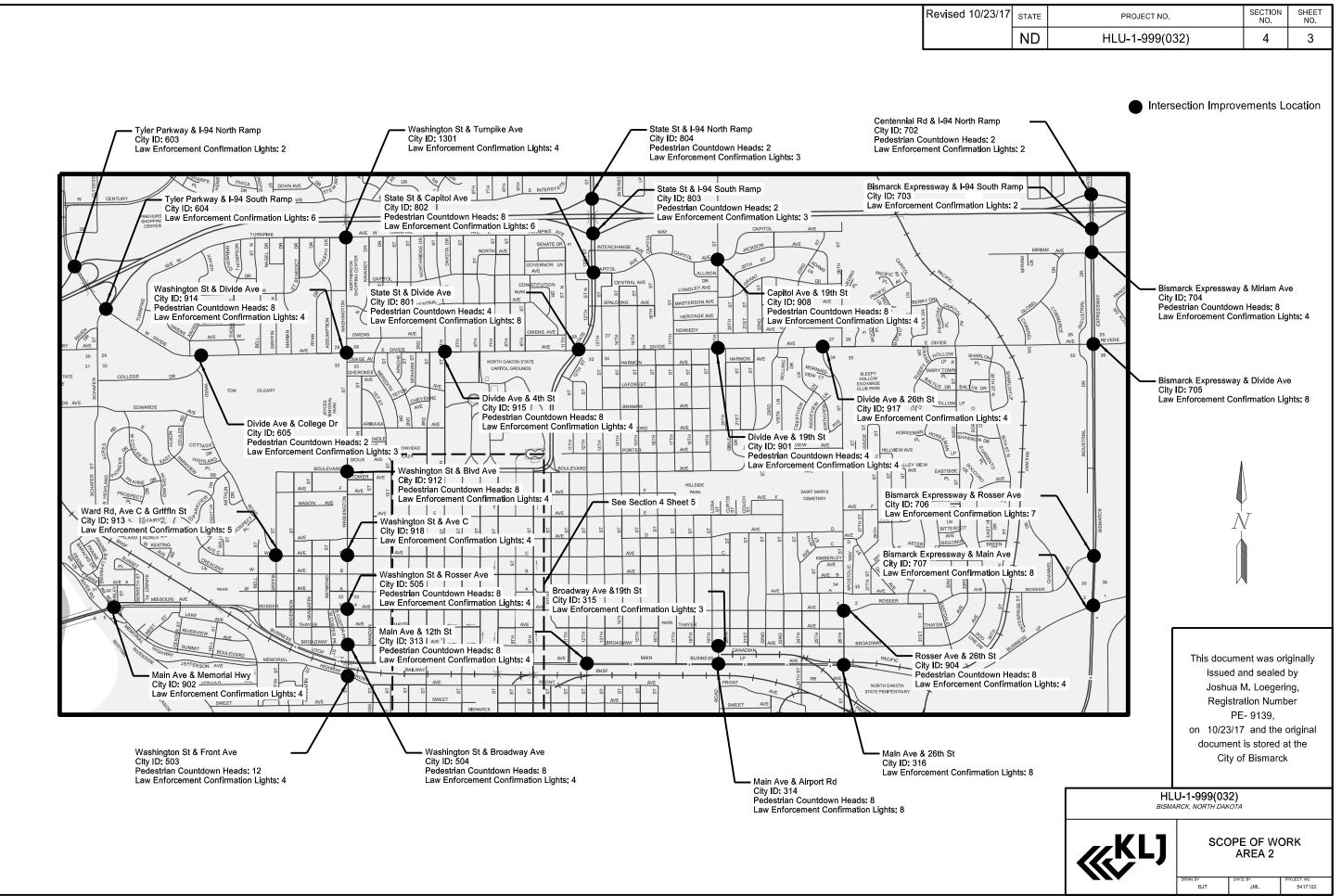


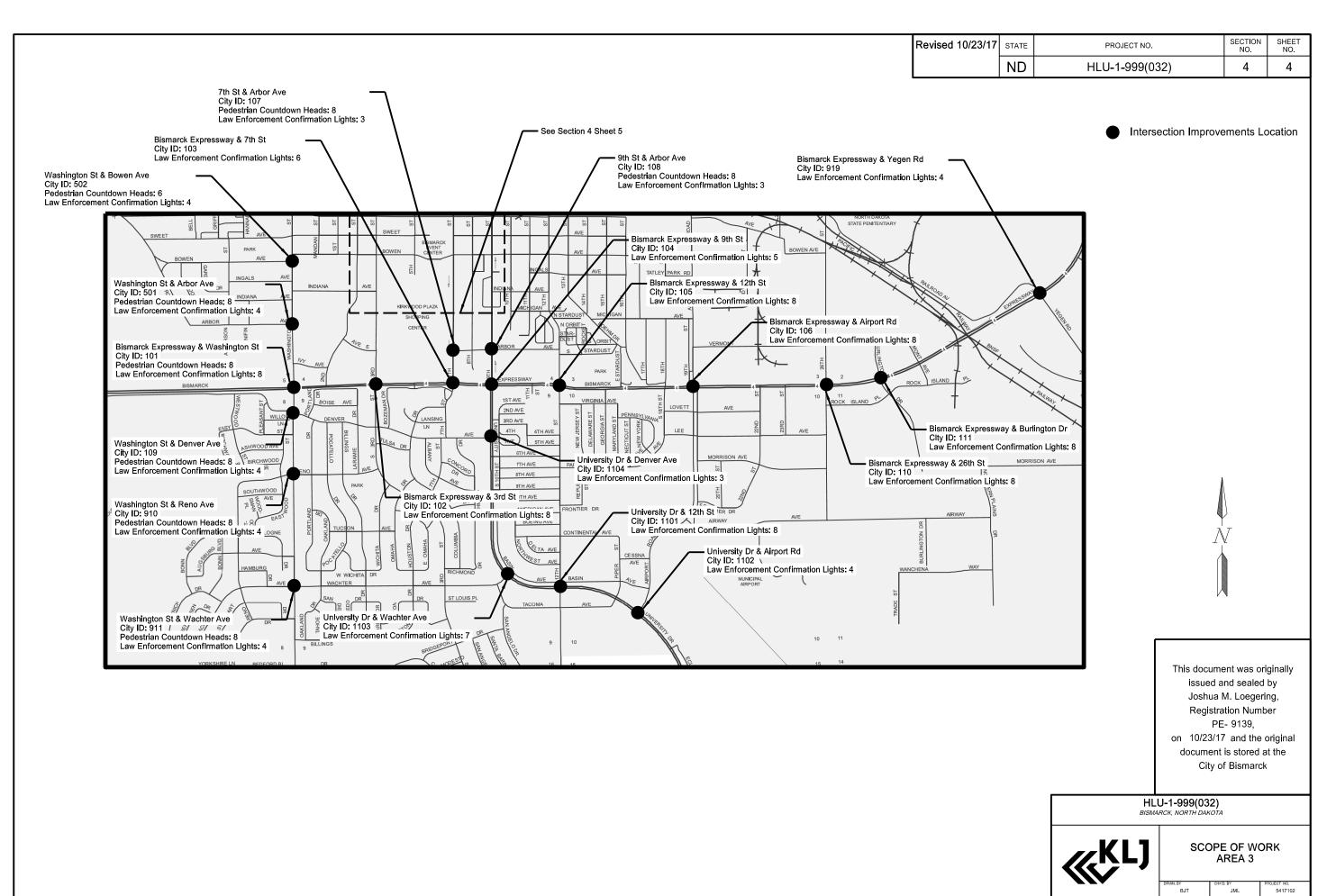
SCOPE OF WORK

Revised 10/23/17	STATE	PROJECT NO.	SECTION NO.	SHEET NO.
	ND	HLU-1-999(032)	4	2

Intersection Improvements Location







Revised 1	0/23/17	STATE	PROJECT NO.	SECTION NO.	SHEET NO.
		ND	HLU-1-999(032)	8	1

CITY OF BISMARCK TRAFFIC SIGNAL SAFETY IMPROVEMENT PROJECT

		CIT OF DISMARCK TRAFFIC SIGNAL SAFET		OVEIVIEIVI	INOSECI		
SPEC	CODE	ITEM DESCRIPTION	UNIT	PRIMARY REGIONAL SYSTEM	SECONDARY REGIONAL SYSTEM	URBAN ROADS	TOTAL
103	100	CONTRACT BOND	L SUM	0.1	0.4	0.5	1.0
702	100	MOBILIZATION	L SUM	0.1	0.4	0.5	1.0
704	1100	TRAFFIC CONTROL	L SUM	0.1	0.4	0.5	1.0
772	2060	PEDESTRIAN COUNTDOWN SIGNAL HEAD-POST MTD	EA	8	99	316	423
772	2061	PEDESTRIAN COUNTDOWN SIGNAL HEAD-PEDESTAL MTD	EA	12	27	10	49
772	2070	LAW ENFORCEMENT CONFIRMATION LIGHT	EA	44	184	270	498

This document was originally issued and sealed by Joshua M. Loegering Registration Number PE- 9139, on 10/23/17 and the original document is stored at the City of Bismarck

HLU-1-999(032) Bismarck, North Dakota QUANTITIES ROJECT NO. 5417102

3:26:02 PM

Revised 10/23/17	STATE	PROJECT NO.	SECTION NO.	SHEET NO.
	ND	HLU-1-999(032)	11	1

	AF	REA 1 - LA	W ENFOR	RCEMENT	CONFIRM	IATION LI	GHT, PEDESTRIAN CO	OUNTDOWN HEAD & PU	SHBUTTON SIGN SUMM	ARIES			
		Section					Light Summary		ountdown Signal Head a		on Sign Summa	ry	
Intersection	City	150 Sheet #	Confirmation Light Detail		Total Confirmation	Pedestrian Countdown	Pedestrian Countdown	R10-3	Signs	Funding Source			
	"		NB	SB	EB	WB	12.1.1.	Signal Head-Post Mtd	Signal Head-Pedestal	Left Arrow	Right Arrow	Double	Jource
Washington St and Interstate Ave	1302	1	1	1	1	1	4	8	0	4	4	0	Urban
Washington St and Century Ave	903	1	2	2	4	4	6	6	0	3	3	0	Urban
Washington St and 43rd Ave	1401	1	5	5	5	5	8	0	0	0	0	0	Urban
Washington St and LaSalle Dr	1402	1	6	6	4	4	8	0	0	0	0	0	Urban
State St and Interstate Ave	805	2	5	4	2	2	6	0	4	0	0	0	Primary
State St and Century Ave	806	2	5	4	2	2	6	1	5	0	0	0	Primary
State St and Weiss Ave	808	2	5	5	2	2	6	2	2	0	0	0	Primary
State St and Calgary Ave	809	2	5	5	1	1	6	4	0	0	0	0	Primary
State St and 43rd Ave	810	3	5	5	1	1	6	0	0	0	0	0	Primary
State St and Skyline Blvd	811	3	1	4	-	1	4	0	0	0	0	0	Primary
State St and LaSalle Dr	812	3	5	5	1	4	7	0	0	0	0	0	Primary
Interstate Ave and 4th St	909	3	1	1	1	1	4	8	0	8	0	0	Urban
Burnt Boat Dr and Tyler Parkway	602	4	2	2	2	4	5	6	2	2	6	2	Urban
Century Ave and Pinehurst Sq	1202	4	1	1	2	2	4	0	0	0	0	0	Urban
Century Ave and Interstate Ave	1201	4	1	1	1	1	4	0	0	0	0	0	Urban
Century Ave and Ithica Dr	1203	4	1	1	1	1	4	0	0	0	0	0	Urban
Century Ave and 4th St	905	5	1	1	2	2	4	8	0	4	4	0	Urban
Century Ave and 11th St	807	5	2	2	2	2	4	8	0	3	5	0	Urban
Century Ave and 19th St	906	5	2	2	4	4	6	8	0	4	4	2	Urban
Centennial Rd and Century Ave	709	5	5	5	5	5	8	0	0	0	0	0	Urban
Centennial Rd and Trenton Dr	708	6	4	4	1	1	6	0	0	0	0	0	Urban
Centennial Rd and 43rd Ave	921	6	3	3	3	3	8	0	0	0	0	0	Urban

This document was originally issued and sealed by Joshua M. Loegering Registration Number PE- 9139, on 10/23/17 and the original document is stored at the City of Bismarck

HLU-1-999(032) Bismarck, North Dakota



AREA 1 QUANTITY SUMMARY

5417102

Revised 10/23/17	STATE	PROJECT NO.	SECTION NO.	SHEET NO.
	ND	HLU-1-999(032)	11	2

	ARE	A 2 - LAW	V ENFOR	CEMENT	CONFIRI	MATION	LIGHT, PEDESTRIAN	COUNTDOWN HEAD & F	PUSHBUTTON SIGN SUM	MARIES			
		Section	Law	v Enforen	nent Con	<u>firmatior</u>	Light Summary	Pedestrian C	ountdown Signal Head a				Funding
Intersection	City ID		Cor	nfirmatio	n Light D	etail	Total Confirmation	Pedestrian Countdown		R10-3	Be Pushbutton	Signs	Source
		Sheet #	NB	SB	EB	WB	Lights	Signal Head-Post Mtd	Signal Head-Pedestal	Left Arrow	Right Arrow	Double	
Washington St and Front Ave	503	7	1	1	1	1	4	10	2	0	0	0	Urban
Washington St and Broadway Ave	504	7	1	1	1	1	4	8	0	2	2	0	Urban
Washington St and Rosser Ave	505	7	1	1	1	1	4	8	0	0	0	0	Urban
Washington St and Ave C	918	7	1	1	1	1	4	0	0	4	4	0	Urban
Washington St and Blvd Ave	912	8	1	1	1	1	4	8	0	4	4	0	Urban
Washington St and Divide Ave	914	8	2	2	2	2	4	8	0	3	5	0	Urban
Washington St and Turnpike Ave	1301	8	2	2	1	1	4	0	0	0	0	0	Urban
Divide Ave and 19th St	901	8	-	1	4	1	4	4	0	3	1	0	Urban
State St and Divide Ave	801	9	4	4	4	4	8	4	0	0	0	0	Secondary
State St and Capitol Ave	802	9	4	4	1	1	6	8	0	0	0	0	Secondary
State St and I-94 South Ramp	803	9	11	5	-	-	3	1	1	0	0	0	Secondary
State St and I-94 North Ramp	804	9	5	1	-	-	3	1	1	0	0	0	Primary
Bismarck Expressway and Rosser Ave	706	10	3	3	3	1	7	0	0	0	0	0	Secondary
Bismarck Expressway and Divide Ave	705	10	3	3	3	3	8	0	0	0	0	0	Secondary
Bismarck Expressway and Miriam Ave	704	10	1	2	1	1	4	6	2	5	1	1	Secondary
Bismarck Expressway and I-94 South Ramp		10	1	1	-	-	2	0	0	0	0	0	Secondary
Centennial Rd and I-94 North Ramp	702	11	2	1	-	-	2	2	0	1	1	0	Secondary
Capitol Ave and 19th St	908	11	1	1	1	1	4	8	0	8	0	0	Urban
Divide Ave and 26th St	917	11	1	1	1	2	4	0	0	0	0	0	Urban
Rosser Ave and 26th St	904	11	1	1	1	1	4	8	0	7	1	0	Urban
Main Ave and Memorial Hwy	902	12	1	1	1	1	4	0	0	0	0	0	Secondary
Main Ave and 12th St	313	12	1	1	1	1	4	8	0	4	4	0	Urban
Main Ave and Airport Rd	314	12	4	4	4	4	8	8	0	4	4	0	Urban
Main Ave and 26th St	316	12	3	3	3	3	8	0	0	0	0	0	Urban
Main Ave and Bismarck Expressway	707	13	3	3	3	3	8	0	0	0	0	0	Secondary
Tyler Parkway and I-94 North Ramp	603	13	1	1	-	-	2	0	0	0	0	0	Urban
Tyler Parkway and I-94 South Ramp	604	13	2	2	4	2	6	0	0	0	0	0	Urban
Divide Ave and College Dr	605	13	1	-	1	2	3	2	0	2	0	0	Urban
Divide Ave and 4th St	915	14	1	1	1	1	4	8	0	7	1	0	Urban
Ward Rd, Ave C and Griffin St	913	14	1	1	1	1	5	0	0	0	0	0	Urban
Broadway Ave and 19th St	315	14	1	_	1	1	3	0	0	0	0	0	Urban

This document was originally issued and sealed by Joshua M. Loegering Registration Number PE- 9139, on 10/23/17 and the original document is stored at the City of Bismarck

HLU-1-999(032) Bismarck, North Dakota



AREA 2 QUANTITY SUMMARY

FOJECT NO. 5417102

Revised 10/23/17	STATE	PROJECT NO.	SECTION NO.	SHEET NO.	
	ND	HLU-1-999(032)	11	3	

AREA 3 - LAW ENFORCEMENT CONFIRMATION LIGHT, PEDESTRIAN COUNTDOWN HEAD & PUSHBUTTON SIGN SUMMARIES													
Intersection	City ID	Section		Law Enforement Confirmation Light Summary				Pedestrian Countdown Signal Head and Push Button Sign Summary					
		1	Confirmation Light Detail				Total Confirmation		Pedestrian Countdown				Funding Source
			NB	SB	EB	WB	Lights	Signal Head-Post Mtd		Left Arrow	Right Arrow	Double	Jource
Washington St and Wachter Ave	911	15	1	1	1	1	4	8	0	8	0	0	Urban
Washington St and Reno Ave	910	15	1	1	1	1	4	8	0	8	0	0	Urban
Washington St and Denver Ave	109	15	2	2	2	1	4	5	3	6	2	0	Urban
Washington St and Bismarck Expressway	101	15	4	4	4	4	8	6	2	6	2	4	Secondary
Washington St and Arbor Ave	501	16	1	1	1	1	4	8	0	8	0	0	Urban
Washington St and Bowen Ave	502	16	1	1	1	1	4	3	3	3	4	0	Urban
7th St and Arbor Ave	107	16	-	1	1	1	3	8	0	4	4	0	Secondary
9th St and Arbor Ave	108	16	1	-	1	1	3	6	2	6	2	0	Secondary
University Dr and Airport Rd	1102	17	1	3	-	1	4	0	0	0	0	0	Secondary
University Dr and 12th St	1101	17	3	3	3	3	8	0	0	0	0	0	Secondary
University Dr and Wachter Ave	1103	17	3	3	3	1	7	0	0	0	0	0	Secondary
Bismarck Expressway and Yegen Rd	919	17	1	-	1	3	4	0	0	0	0	0	Secondary
Bismarck Expressway and 3rd St	102	18	3	3	3	3	8	0	0	0	0	0	Secondary
Bismarck Expressway and 7th St	103	18	1	4	1	3	6	0	0	0	0	0	Secondary
Bismarck Expressway and 9th St	104	18	1	-	3	3	5	0	0	0	0	0	Secondary
Bismarck Expressway and 12th St	105	18	3	3	3	3	8	0	0	0	0	0	Secondary
Bismarck Expressway and Airport Rd	106	19	3	3	3	3	8	0	0	0	0	0	Secondary
Bismarck Expressway and 26th St	110	19	3	3	3	3	8	0	0	0	0	0	Secondary
Bismarck Expressway and Burlington Dr	111	19	3	4	3	3	8	0	0	0	0	0	Secondary
University Dr and Denver Ave	1104	19	1	1	1	-	3	0	0	0	0	0	Secondary

This document was originally issued and sealed by Joshua M. Loegering Registration Number PE- 9139, on 10/23/17 and the original document is stored at the City of Bismarck

HLU-1-999(032) Bismarck, North Dakota



AREA 3 QUANTITY SUMMARY

ROJECT NO. 5417102

