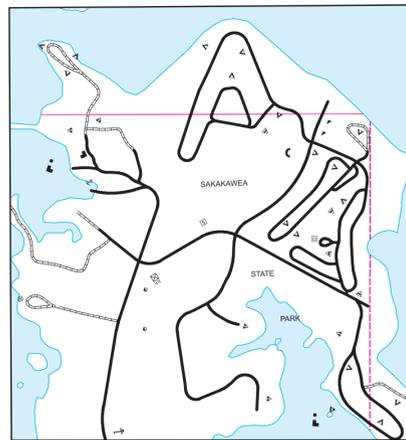
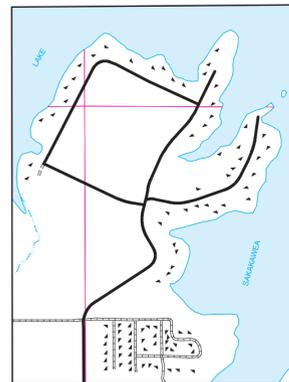


**GENERAL LEGEND**

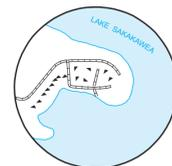
<p><b>ROADS AND ROADWAY FEATURES</b></p> <ul style="list-style-type: none"> <li>PRIMITIVE ROAD</li> <li>UNIMPROVED ROAD</li> <li>GRADED AND DRAINED ROAD</li> <li>GRAVEL GRADED AND DRAINED ROAD</li> <li>PAVED ROAD</li> <li>STREETS IN UNINCORPORATED AREAS</li> <li>COUNTY MAJOR COLLECTOR</li> <li>ROUTE NUMBER</li> <li>POINTS BETWEEN WHICH DISTANCES ARE MEASURED</li> <li>STATE HIGHWAY SYSTEM</li> </ul> <p><b>RAILROADS</b></p> <ul style="list-style-type: none"> <li>RAILROAD (ANY NUMBER OF TRACKS USED BY A SINGLE OPERATING CO.)</li> <li>RAILROAD STATION</li> <li>RAILROAD GRADE CROSSING</li> <li>RAILROAD ABOVE</li> </ul> <p><b>BOUNDARIES</b></p> <ul style="list-style-type: none"> <li>COUNTY LINE</li> <li>TOWNSHIP LINE</li> <li>CORPORATE LINE</li> <li>SECTION LINE</li> <li>MATCH LINE BETWEEN ADJOINING SHEETS OF SAME COUNTY</li> <li>BOUNDARY TO MARK ENLARGEMENT INSET</li> <li>MONUMENT - SMALL, HISTORIC SITE</li> <li>WILDLIFE MANAGEMENT AREA</li> <li>STATE PARKS</li> <li>STATE SCHOOL LAND</li> <li>NATIONAL GRASSLANDS</li> <li>RESERVOIR BOUNDARY (TAKING LINE)</li> <li>NATIONAL PARKS AND OTHER RESERVATIONS</li> </ul> <p><b>DRAINAGE</b></p> <ul style="list-style-type: none"> <li>INTERMITTENT STREAM (NARROW)</li> <li>NARROW STREAM</li> <li>WIDE STREAM</li> <li>WIDE STREAM WITH DAM</li> <li>LAKE, RESERVOIR, OR POND</li> <li>LAKE, RESERVOIR, OR POND WITH DAM</li> <li>MARSH OR SWAMP LAND</li> <li>DRAINAGE DITCH</li> <li>IRRIGATION DITCH</li> <li>CANAL</li> </ul> <p><b>NAVIGATION</b></p> <ul style="list-style-type: none"> <li>DOCK, PIER, OR LANDING</li> </ul> <p><b>STRUCTURES</b></p> <ul style="list-style-type: none"> <li>HIGHWAY BRIDGE, GENERAL</li> <li>DAM WITH ROAD</li> <li>MINOR DRAINAGE STRUCTURE</li> <li>CONCRETE FORD OR DIP</li> <li>FORD - ROAD ESTABLISHED</li> </ul> <p><b>MISCELLANEOUS</b></p> <ul style="list-style-type: none"> <li>TRIANGULATION STATION</li> <li>DOT TO INDICATE LOCATION OF ANY CULTURAL FEATURE SHOWN OUT OF POSITION</li> <li>ALL VACANT CULTURE INDICATED BY OPEN SYMBOL</li> <li>LATITUDE AND LONGITUDE</li> </ul>	<p><b>PUBLIC SERVICE FACILITIES</b></p> <ul style="list-style-type: none"> <li>HIGHWAY GARAGE</li> <li>GARBAGE OR RUBBISH DUMP</li> <li>SEWAGE DISPOSAL PLANT</li> <li>AUTOMOBILE GRAVEYARD</li> <li>WATER SUPPLY STAND PIPE OR TANK</li> <li>POWER PLANT</li> <li>POWER SUBSTATION</li> <li>BOOSTER STATION</li> <li>BROADCASTING STATION (RADIO OR TV)</li> <li>COMMUNICATION TOWER</li> <li>NATIONAL PARK GARAGE</li> <li>MUNICIPAL BUILDING</li> </ul> <p><b>INDUSTRIAL</b></p> <ul style="list-style-type: none"> <li>STORE OR SMALL BUSINESS ESTABLISHMENT</li> <li>FACTORY OR INDUSTRIAL PLANT</li> <li>GROUP OF STORAGE TANKS (OIL OR GAS)</li> <li>Gauging or Pumping Station</li> <li>WAREHOUSE - GENERAL</li> <li>STOCK YARD - LOADING PEN OR CORRAL</li> <li>GRAVEL PIT</li> <li>MINE - SHAFT OR DRIFT (ANY KIND)</li> </ul> <p><b>CONSERVATION AND RECREATION</b></p> <ul style="list-style-type: none"> <li>PICNIC GROUND</li> <li>PLAYGROUND, BALL FIELD, ETC.</li> <li>BATHING BEACH OR SWIMMING POOL</li> <li>SCENIC SITE</li> <li>CAMP SITE, NO PERMANENCE (TENTS OR TRAILER PARKING)</li> <li>TOURIST COURT, OR MOTEL</li> <li>SMALL PARK (SP-STATE, CP-COUNTY, MP-MUNICIPAL, WP-WAYSIDE PARK)</li> <li>GOLF GROUND OR COUNTRY CLUB</li> <li>FAIR GROUND, RACE COURSE, SPEEDWAY</li> <li>GUIDE HOUSE OR GATE HOUSE</li> <li>FISH HATCHERY</li> <li>RIFLE CLUB</li> <li>MARINA</li> <li>DRIVE-IN THEATER</li> </ul> <p><b>FARM UNITS, DWELLINGS, ETC.</b></p> <ul style="list-style-type: none"> <li>FARM UNIT (FARM UNITS SHOWN IN MUNICIPAL LIMITS INDICATE FARM BUILDINGS FOR FARM USE)</li> <li>DWELLING OTHER THAN FARM</li> <li>ROHS OR GROUPS OF DWELLINGS</li> <li>CLOSELY SPACED (FIGURE DENOTES NUMBER OF DWELLINGS)</li> <li>SEASONAL OR SUMMER COLONY</li> <li>DWELLING</li> <li>SEASONAL DWELLINGS CLOSELY SPACED</li> <li>CHURCH</li> <li>CEMETERY</li> <li>CHURCH WITH CEMETERY ADJACENT</li> </ul> <p><b>CITY AND VILLAGE CENTERS</b></p> <ul style="list-style-type: none"> <li>COUNTY SEAT</li> <li>OTHER CITIES AND VILLAGES</li> <li>INCORPORATED CITY OR VILLAGE (GENERALIZED)</li> </ul> <p><b>AIRPORTS</b></p> <ul style="list-style-type: none"> <li>AIRFIELD, LIMITED FACILITIES</li> <li>LANDING AREA OR STRIP</li> <li>AIRWAY LIGHT BEACON, GENERAL</li> </ul> <p><b>NATURAL FEATURES</b></p> <ul style="list-style-type: none"> <li>PROMINENT ELEVATION - WITH NAME</li> </ul>
---	--



INSET NO. 1  
SEC'S. 24 & 25, T. 147 N., R. 85 W.  
SEC'S. 19 & 30, T. 147 N., R. 84 W.



INSET NO. 2  
SEC'S. 22, 23, 26, & 27, T. 147 N., R. 85 W.



INSET NO. 3  
SEC. 13, T. 147 N., R. 90 W.

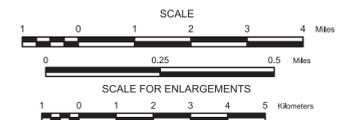


STATE OF NORTH DAKOTA  
DIAGRAM OF COUNTIES



# GENERAL HIGHWAY MAP MERCER COUNTY NORTH DAKOTA

PREPARED BY THE  
NORTH DAKOTA DEPARTMENT OF TRANSPORTATION  
PLANNING / ASSET MANAGEMENT DIVISION  
IN COOPERATION WITH THE  
U.S. DEPARTMENT OF TRANSPORTATION  
FEDERAL HIGHWAY ADMINISTRATION



2013

BASED ON AERIAL PHOTOGRAPHY OF 1958  
GROUND INVENTORY OF 2013  
AERIAL INVENTORY OF 2013  
UNIVERSAL TRANSVERSE MERCATOR ZONE 14  
NORTH AMERICAN DATUM 83

**Notice of Disclaimer**  
The North Dakota Department of Transportation (NDDOT) makes this map available on an "as is" basis as a public service. Under no circumstances does NDDOT warrant or certify the information to be free of errors or deficiencies of any kind. NDDOT specifically disclaims all warranties, express or implied, including but not limited to the warranties of merchantability and fitness for a particular purpose.

COPIES OF THIS MAP ARE AVAILABLE FOR PUBLIC USE AT A NOMINAL COST FROM:  
MAP SALES, N.D. DEPT. OF TRANSPORTATION, 608 E. BLVD. AVE., BISMARCK, N.D. 58505-0700